

WORLD WAR 1 BATTLEFIELD ITINERARIES









2018 marked the centenary year to the end of World War 1 in Taita Taveta County in Kenya which pitted forces from German ruled Tanganyika against British forces protecting the British colonies in British East Africa (now Kenya & Uganda), Nyasaland (now Malawi) and the adjacent Northern Rhodesia (now Zimbabwe) and the Belgian Congo (now The DRC).

The first shot that signified the start of The World War 1 land campaign in the East African region was fired on 15th August 1914 at the border town of Taveta in Taita Taveta County, Kenya. The then Acting District Commissioner fired the shot from the then Taveta Police station (The Old British East Africa Police Station). That shot killed a German soldier named F. Broecker whose grave is in The Taveta Commonwealth War Graves Commission (CWGC) European World War 1 Cemetery.

Battlefield tourism specializes in tours of battlefields, cemeteries, memorials and related historic sites all around the world. It focuses on historic battlefields where the fighting is long past and is now strongly linked to heritage and commemoration.

Taita Hills Wildlife Sanctuary, Kenya has taken the lead in East Africa by identifying all these leads and has come up with an exciting historical journey told in pictures and an artefacts museum at Taita Hills Resort & Spa. This museum will be the start point of the "Taita Hills Wildlife Sanctuary World War 1 battlefield tours. With sites demarked around the sanctuary, there is an opportunity to learn more about the significance of these locations in relation to World War 1 in Kenya.

WW1 BATTLEFIELD SITES

Mile 27 on the Voi – Maktau Military Line

Close to Mashoti is the site of a skirmish between a coy section of the 25th Battalion Loyal North Lancashire Regiment and a group of German saboteurs where they engaged in close hand to hand combat resulting in fatalities on both sides. One can often drive close to the top followed by a short walk to the fort. Maktau Railway Station on the now abandoned military line between Voi and Taveta is an interesting visit to view the railway lines and few signals that still remain.

Mashoti Fort

Built by the Loyal North Lancashire Regt in late 1915, trenches and regulation designed British Fort laid out according to the 'book'. Today, it is eroded but remnants are still visible and easily accessible for viewing.

Maktau

A dusty sleepy little village today. In 1915 it accommodated over 20,000 Empire troops and the first airfield in East Africa. Unfortunately nothing remains of the important role the area played.

Nearby is Pequet Hill with remains of dry stone wall fortifications with magnificent views over the Plains of Tsavo National Park and Mt. Kilimanjaro in the distance.

Maktau Commonwealth War Graves Commission (CWGC) Indian WW1 Memorial

CWGC Memorial commemorates the Indian soldiers who were killed defending General Malleson during an ambush by the German forces. It originally had British casualties who were re-interred at Voi.

Snipers Baobab Tree

Legend has it that a German woman was camped in this magnificent hollow Baobab Tree, targeting British troops as they tried to attack Salaita Hill.



A Royal Navy Air Service No 4 Expeditionary Sqd Caudron GIII with its 89hp Gnome engine gaining revs prior to take off from Maktau as ground crew hang on until the pilot signals them to release the craft. Max speed was about 60mph.



Voi Railway Station Nov 1914. Note the large number of straw bales of fodder that was needed to feed the oxen, horses, mules and other livestock on the front at Maktau.



Carrier Corps Porters were used through out the East African Campaign




In late 1915 motorised transport arrived in East Africa.These Model T Fords never superseded the use of porters who did not need made up roads and tracks

WW1 BATTLEFIELD SITES





German Schutztruppe dug in on Salaita Hill October 1914.



Maktau Camp, home, between 1914 & 1916 to thousands of British Empire Forces as they prepared to head for the front towards Mt Kilimaniaro off in the distance.



The Voi-Maktau Military Railway line.

Salaita Hill

Described by the British Commanders as the "cork in the bottle" that had to be taken out before the contents of German East Africa were revealed. Strategically located between the Pare Mountains in the South and Mt. Kilimanjaro in the west. Salaita was quickly occupied and made into a strong defensive position by the Germans in 1914. The hill was attacked thrice by the British who were beaten off with heavy loss each time.

Mahoo Area

A Church Missionary Society mission post that was occupied by the Germans in September 1914 and subsequently fortified by them. Several well preserved trenches can still be seen here.

Taveta Common Wealth War Graves Commission (CWGC)

European WW1 Cemetery Mainly holds the dead from the various attacks made on Salaita and the surrounding area and also from the battle at Latema & Reata Ridges. Also has the dead from the German war. On a Battlefield Tour, ceremonial wreaths may be placed on the Cross of Sacrifice.

Former Taveta Police Station (The Old

British East Africa Police Station) In desperate need of restoration. It was from this building that the first shots of the land campaign were fired from, signaling the start of the East African Campaign.

Taveta Common Wealth War Graves **Commission (CWGC) Indian WW1** Cemeterv

A memorial to 29 Indian soldiers killed in the area during the East African Campaign.

Voi Commonwealth War Graves **Commission WW1 Cemetery**

A consolidated cemetery with graves recovered from scattered burial places, after the war and re-interred here. Lt. Dartnell VC is buried here.

SHORT ITINERARY

1 Night / 2 Days

(WW1 Battlefield Experience with Guide)

- Ex Mombasa Clients Will have Lunch in Tsavo East as they do Game drives in the Area
- * Ex Nairobi Clients Will either carry packed lunch boxes from Nairobi OR Stop-over for Lunch at Tsavo Bridge Area

| DAY | DETAILS | OVERNIGH ⁻ |
|-------|--|-----------------------|
| Day 1 | Meet at Taita Hills Safari Resort & Spa | |
| | Power Point Presentation with introduction to WW1 | |
| | Guided interpretation of the World War 1 artefacts displays with a knowledgeable historian from the lodge. | |
| | Visit – Mile 27 on The Voi-Maktau Military line - accompanied by a guide to Mile 27 which is the nearest point of the Voi-Taveta Military Railway line built in 1915. This is the area where the Germans had targeted to bomb the railway line. The British ambushed them and this was the site of an intense skirmish between German & British forces on 29th September, 1915. Guests will note the details of the rails, the Company that manufactured them in 1915 and their significance. | |
| | The guide will take you through the story of the battle and the activities that took place in the surrounding area before returning to your vehicle waiting alongside the railway crossing on the | |
| | road. Visit – Mashoti Fort - Drive on towards Mashoti Fort, a ridge stretching across the road between | |
| | Mashoti Hill and the Taita Hills, The location of Mashoti Fort and camp was built in August 1915 as a subsidiary camp to alleviate congestion and the lack of an adequate water supply at Maktau, the Head Quarters for the Mombasa-Voi Command area. | |

| 1 12 | "사람이 있는 것 같이 있는 것 같은 것 같 |
|-------|--|
| DAY | DETAILS |
| Day 2 | Walk around the remains of Mashoti Fort with its sunl works, fire bays and remains of the machine gun parage the fact that very little stone work was used in this ear |
| | Sundowner Cocktail at Kudu point – located within the (Time permitting) |
| | Dinner & Overnight at Taita Hills Safari Resort & Spa |

Distances in KM's between historical sites

| FROM | то | KM'S BY ROAD |
|---|---|--------------|
| Taita Hills Safari Resort & Spa | Mile 27 on the Voi-Maktau Military Line | 1 |
| Mile 27 on the Voi-Maktau Military Line | Mashoti Fort | 5 |
| Mashoti Fort | Kudu Point | 10 |
| Kudu Point | Taita Hills Safari Resort & Spa | 4 |
| Total | | 20 |

For a packaged quotation on any of the above Itinerary, Contact your preferred Travel Agent/ Tour operator/ DMC or email us at reservations@taitahillssafariresort.com

| 이 지지 않는 것이 가만하고 한 것이 있는 것이 없다. | |
|--|----------------------------------|
| [] : [: 알았는 것 [: [: [:] :] :] : [: [| aita Hills Safari esort & Spa |
| e Taita Hills Wildlife Sanctuary | |

REGULAR ITINERARY

2 Nights/ 3 Days

(WW1 Battlefield Experience with a guide)

- Ex-Mombasa clients will have Lunch in Tsavo East as they do Game drives in the area.
- * Ex-Nairobi clients will either carry packed lunch boxes from Nairobi OR stop-over for Lunch in the Tsavo Bridge area.

| DAY | DETAILS | OVERNIGHT |
|-------|--|------------------|
| Day 1 | Power Point Presentation with introduction to WW1 | |
| | Guided interpretation of the World War 1 artefacts displays with a knowledgeable historian from the lodge. | |
| | Visit – Mile 27 on The Voi-Maktau Military line - accompanied by a guide to Mile 27 which is the nearest point of the Voi-Taveta Military Railway line built in 1915. This is the area where the Germans had targeted to bomb the railway line. The British ambushed them, and this was the site of an intense skirmish between German & British forces on 29th September 1915. Guests will note the details of the rails, the Company that manufactured them in 1915 and their significance. | |
| | The guide will take you through the story of the battle and the activities that took place in the surrounding area before returning to your vehicle waiting alongside the railway crossing on the road. | |
| | Visit – Mashoti Fort | |
| | Drive on towards Mashoti Fort, a ridge stretching across the road between Mashoti Hill and the Taita Hills. The location of Mashoti Fort and camp was built in August 1915 as a subsidiary camp to alleviate congestion and the lack of an adequate water supply at Maktau, the Head Quarters for the Mombasa-Voi Command area. | |
| | Walk around the remains of Mashoti Fort with its sunken command post, the perimeter breast works, fire bays and remains of the machine gun parapets. These are all clearly visible despite the fact that very little stonework was used in this earthen structure. | Salt Lick Safari |

Salt Lick Safari Lodge.

| - | |
|--|---|
| | DETAILS |
| 2 | Early morning Breakfast at Salt Lick Safari Lodge |
| | Depart with Lunch boxes |
| | Depart for Maktau, the site of a Camp for over 20,000 British East Africa. |
| | Your Guide will take you through the story of the batt each site. |
| | Visit – Maktau Railway Station & walk around the Co (CWGC) Indian WW1 Memorial. |
| | Visit – Pequet Hill (Climb the Hill on foot) |
| | Visit – The Snipers Baobab Tree |
| | Visit – Salaita Hill (cimb the hill on Foot) |
| and the second s | Visit – Mahoo Area/ Mahoo Hills (drive up the hills) – Mahoo Fort, The Observation Tower. This is also the Pla Africa, "The Taveta Chronicles" was printed. |
| | Visit – Taveta Commonwealth War Graves Commissio –This is where F. Broecker is commemorated. He was c and the first casualty of World War 1. |
| | Visit – Former Taveta Police Station (The Old British Eas building that the first shot that killed F. Broecker on 15th begining of WW1 in Kenya. |
| | Visit – Taveta Commonwealth War Graves Commission |
| | Return to the Lodge via Maktau WW1 water pipeline. 1 hr Cocktail @ The Salt Lick Bar over-looking the salt |
| | Dinner & Overnight at Salt Lick Safari Lodge |

DAY

Day

Dinner & Overnight at Salt Lick Safari Lodge

OVERNIGHT

000 Empire troops and the first airfield in

attle and the activities that took place at

Commonwealth War Graves Commission

– Here you will see The Mahoo Hills, The Place where The First Newspaper in East

sion (CWGC) European WW1 Cemetery s a German soldier in the advance party

East Africa Police Station). It was from this 5th August, 1914 was fired. Signaling the

on (CWGC) Indian WW1 Cemetery

e. alt lick water hole Salt Lick Safari Lodge

REGULAR ITINERARY

| DAY | DETAILS | OVERNIGHT |
|-------|--|-----------|
| Day 3 | Breakfast at Salt Lick Safari Lodge | |
| | As guests depart, enroute to Nairobi/Mombasa Visit – Voi Commonwealth War Graves Commission (CWGC) WW1 Cemetery | |

Distances in KM's between historical sites

| FROM | то | KM'S BY ROAD |
|---|---|--------------|
| Taita Hills Safari Resort & Spa | Mile 27 on the Voi-Maktau Military Line | |
| Mile 27 on the Voi-Maktau Military Line | Mashoti Fort | 5 |
| Mashoti Fort | Kudu Point | 12 |
| Salt Lick Safari Lodge | Taita Hills Safari Resort & Spa | 6 |
| Taita Hills Safari Resort & Spa | Maktau Railway Station & Maktau Commonwealth War Graves Commission (CWGC) Indian WW1 Memorial | 19 |
| Maktau Railway Station & Maktau Commonwealth War Graves Commission (CWGC) Indian WW1 Memorial | Pequet Hill | 5 |
| (CWGC) Indian W | | |
| Pequet Hill | Sniper's Baobab Tree | 46 |
| Sniper's Baobab Tree | Salaita Hill | 1 |
| Salaita Hill | Mahoo Area/Mahoo Hills | 11 |

| FROM | то | KM'S BY ROAD |
|---|---|--------------|
| Mahoo Area/Mahoo Hills | *Taveta Commonwealth War Graves Commission (CWGC) European WW1 Cemetery | 2 |
| *Taveta Commonwealth War Graves Commission (CWGC) European WW1 Cemetery | *Former Taveta Police Station (The old British East Africa Police Station) | 0 |
| *Former Taveta Police Station (T <mark>he old</mark> British East Afric <mark>a</mark> Police Station) | *Taveta Commonwealth War Graves Commission (CWGC) European WW1 Cemetery | 0 |
| *Taveta Commonwealth War Graves Commission (CWGC) European WW1 Cemetery | *Former Taveta Police Station (The old British East Africa Police Station) | 90 |
| Total | | 198 |

*All one area. Vehicle will be parked in one location and guests walk to visit the three different sites.

For a packaged quotation on any of the above ltinerary, Contact your preferred Travel Agent/ Tour operator/ DMC or email us at reservations@taitahillssafariresort.com

LONG ITINERARY

3 Nights/4 Days

(WW1 Battlefield Experience with Ranger Guide)

- Ex Mombasa Clients Will have Lunch in Tsavo East as they do Game drives in that Area
- * Ex Nairobi Clients Will either carry packed lunch boxes from Nairobi OR Stop-over for Lunch at Tsavo Bridge Area

| AY | DETAILS | OVERNIGHT |
|----------------|--|------------------------------------|
| Day 1 | Meet at Taita Hills Safari Resort & Spa | |
| After .unch | Guided interpretation of the World War 1 artefacts displays with a knowledgeable historian from the lodge. | |
| | Visit – Mile 27 on The Voi-Maktau Military line - accompanied by a guide to Mile 27 which is the nearest point of the Voi-Taveta Military Railway line built in 1915. This is the area where the Germans had targeted to bomb the railway line. The British ambushed them, and this was the site of an intense skirmish between German & British forces on 29th September 1915. Guests will note the details of the rails, the Company that manufactured them in 1915 and their significance. | |
| | The guide will take you through the story of the battle and the activities that took place in the surrounding area before returning to your vehicle waiting alongside the railway crossing on the road. | |
| | Visit – Mashoti Fort | |
| | Drive on towards Mashoti Fort, a ridge stretching across the road between Mashoti Hill and the Taita Hills. The location of Mashoti Fort and camp was built in August 1915 as a subsidiary camp to alleviate congestion and the lack of an adequate water supply at Maktau, the Head Quarters for the Mombasa-Voi Command area. | |
| | Walk around the remains of Mashoti Fort with its sunken command post, the perimeter breast works, fire bays and remains of the machine gun parapets. These are all clearly visible despite the fact that very little stonework was used in this earthen structure. | Taita Hills Safari Resort & Spa |
| | Dinner & Overnight at Taita Hills Safari Resort & Spa | |

| YAC | DETAILS |
|----------------|---|
| Day 2 | Early morning Breakfast at Salt Lick Safari Lodge |
| After Lunch | Depart with Lunch boxes |
| | Depart for Maktau, the site of a Camp for over 20,0 British East Africa. |
| | Your Guide will take you through the story of the bo each site. |
| | Visit – Maktau Railway Station & walk around th Commission (CWGC) Indian WW1 Memorial. Visit – Pequet Hill (Climb the Hill on foot) |
| | Visit – The Snipers Baobab Tree |
| | Visit – Salaita Hill (climb the hill on Foot) |
| | Stop over for a Picnic Lunch |
| | Visit – Mahoo Area/ Mahoo Hills (drive up the hills) Mahoo Fort, The Observation Tower. This is also the Africa, "The Taveta Chronicles" was printed. |
| | Visit – Taveta Commonwealth War Graves Commiss –This is where F. Broecker is commemorated. He was and the first casualty of World War 1. |
| | Visit – Former Taveta Police Station (The Old British E building that the first shot that killed F. Broecker on 15 beginning of WW1 in Kenya. |
| | Visit – Taveta Commonwealth War Graves Commissio |
| | Check out of Taita Hills Safari Resort & Spa – and ch Dinner & Overnight. |

OVERNIGHT

,000 Empire troops and the first airfield in

pattle and the activities that took place at

the Maktau Commonwealth War Graves

– Here you will see The Mahoo Hills, The Place where The First Newspaper in East

ssion (CWGC) European WW1 Cemetery as a German soldier in the advance party

East Africa Police Station). It was from this 15th August 1914 was fired . Signaling the

sion (CWGC) Indian WW1 Cemetery

check in to Salt Lick Safari Lodge for

pove Itinerary, Contact your preferred Travel Agent/ Tour operator/ DMC or email us at reservations@taitahillssafariresort.com

Salt Lick Safari Lodge

LONG ITINERARY

| DAY | DETAILS | OVERNIGHT |
|-------|---|------------------|
| Day 3 | Breakfast @ Salt Lick Safari Lodge Depart for Maktau, the site of a Camp for over 20,000 Empire troops and the first airfield in British East Africa. | |
| | Your Guide will take you through the story of the battle and the activities that took place at each site. | |
| | Visit - Maktau Railway Station & walk around the Maktau Commonwealth War Graves Commission (CWGC) Indian WW1 Memorial. | |
| | Visit - Pequet Hill (climb the hill on foot) | |
| | Drive back for Lunch at Taita Hills Safari Resort & Spa | |
| | Relax around the manicured gardens or cool off in the swimming pool | |
| | Book a relaxing massage treatment (These must be booked at least 24 hrs prior) | |
| | As the sunsets board your safari vehicle for a short early evening game drive and return to Salt Lick Safari Lodge | Salt Lick Safari |
| | 1 hr Cocktail @ The Salt Lick Bar over-looking the salt lick water hole | Lodge |
| | Dinner & Overnight at Salt Lick Safari Lodge | |
| Day 4 | Breakfast Salt Lick Safari Lodge | |
| | As guests depart, enroute to Nairobi/Mombasa | |
| | Visit – Voi Commonwealth War Graves Commission (CWGC) WW1 Cemetery | |

LONG ITINERARY DISTANCE IN KM'S

| FROM | то | KM'S BY ROAD |
|---|---|--------------|
| Taita Hills Safari Resort & Spa | Mile 27 on the Voi-Maktau Military Line | 1 |
| Mile 27 on the Voi-Maktau Military Line | Mashoti Fort | 5 |
| Mashoti Fort | Taita Hills Safari Resort & Spa | 6 |
| Taita Hills Safari Resort & Spa | The Sniper's Baobab Tree | 70 |

Distances in KM's between historical sites

| FROM | то | KM'S BY ROAD |
|---|---|--------------|
| The Sniper's Baobab Tree | Salaita Hill | |
| Salaita Hill | Mashoti Fort | 11 |
| Mahoo Area/Mahoo Hills | *Taveta Commonwealth War Graves Commission (CWGC) European WW1 Cemetery | 2 |
| *Taveta Commonwealth War Graves Commission (CWGC) European WW1 Cemetery | *Former Taveta Police Station (The old British East Africa Police Station) | 0 |
| *Former Taveta Police Station (The old British East Africa Police Station) | *Taveta Commonwealth War Graves Commission (CWGC) European WW1 Cemetery | 0 |
| Taveta Commonwealth War Graves Commission (CWGC) European WW1 Cemetery | Taita Hills Safari Resort & Spa | 84 |
| Taita Hills Safari Resort & Spa | Salt Lick Safari Lodge | 6 |
| Salt Lick Safari Lodge | Maktau Railway Station & Maktau Commonwealth War Graves Commission (CWGC) Indian WW1 Memorial | 25 |
| Maktau Railway Station & Maktau Commonwealth War Graves Commission (CWGC) Indian WW1 Memorial | Pequet Hill | 5 |
| Pequet Hill | Taita Hills Safari Resort & Spa | 24 |
| Taita Hills Safari Resort & Spa | Salt Lick Safari Lodge | 6 |
| Total | | 246 |

*All one area. Vehicle will be parked in one location and guests walk to visit the three different sites. For a packaged quotation on any of the above ltinerary, Contact your preferred Travel Agent/ Tour operator/ DMC or Email us at reservations@taitahillssafariresort.com

PLACES TO STAY




Taita Hills Wildlife Sanctuary

Welcome to Taita Hills Wildlife Sanctuary. A luxury private wildlife sanctuary in Kenya's Tsavo with an immense history on WW1. The Sanctuary has taken the lead in East Africa by identifying all these leads and has come up with an exciting historical journey told in pictures and an artefacts museum.



Salt Lick Safari Lodge

With 96 unique rooms, all elevated on stilts and built across two levels, Salt Lick Safari Lodge is Kenya's flagship lodge famed for being among the world's most photographed lodges.







Taita Hills Safari Resort & Spa

Located in what was once a battlefield during the 1st World War, Taita Hills Safari Resort & Spa has a unique & rare architectural German fort build with 60 spacious rooms and 2 suites. Your stay here is the starting point of your WW1 battlefield tour.

ITINERARY NOTES

- On the first evening on Safari a 30 minute multimedia presentation will be aired before dinner.
- Every evening, there will be discussions on the day's events and a brief on the following day's activities.
- During the battlefield excursions, there will be time to view and photograph the wild life, bird life, flora and fauna of the eco-system not only from the vehicles but also whilst walking to the various sites. An armed Kenya Wildlife department ranger will accompany all groups where relevant.
- · Strong walking shoes or good runners / trainers are necessary. Taita Hills Safari Resort & Spa has a swimming pool to cool off after a hot day out on excursions.
- Pre travel reading on the destination and WW1 history is recommended in order to get a better feel and appreciation for the campaign as it unfolds. These are the most recent books on the campaign. Some are however out of print.

Guidelines

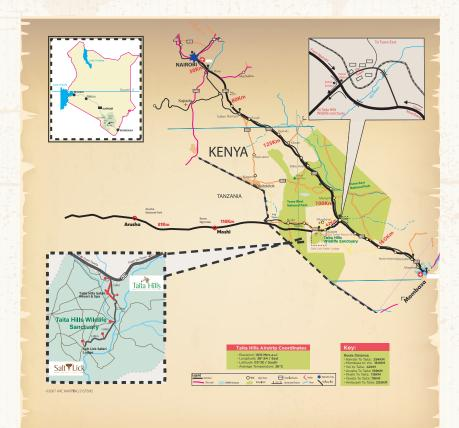
For all Domestic & International Tour Operators who will package and sell any of the above itineraries, it is recommended to use the following Trained & Certified Guides from the Taita Hills Wildlife Sanctuary.

- Mr. Willie Mwadilo Lodge Manager; Salt Lick & Taita Hills Safari Resort & Spa (Trained & Certified Tour Guide / Battlefield Historian).
- Trained Tour Guides available at the lodge please contact the lodge reception

Recommended Reading before embarking on the "Taita Hills World War 1

Battlefield Tours"

- · Guerrillas of Tsavo, by James G Wilson Available at the shop
- Tip and Run" by Edward Paice
- The Battle for the Bundu" by Charles Miller
- Great War East African Association www.gweaa.com
- Guerillas of Tsavo www.guerillasoftsavo.com
- The Soldiers Burdon www.kgiserscross.com






2021 Taita Hills Wildlife Sanctuary World War 1 (WW1) Battlefield Tours

For a packaged quotation on any of the above three Itineraries, Contact your preferred Travel Agent/Tour operator/ DMC or email us at reservations@taitahillssafariresort.com

www.taitahillswildlifesanctuary.com

BOOK NOW!



Kings African Rifles British Officers tropical uniform

. ..

Standard issue British Army pattern, tropical drill Khaki shirt with an open collar frequently worn with shorts and puttees, sam brown belt with a sword frog, tropical Wolseley pith helmet and water bottle



Reservations Contact Details:Tel: Tel: +254 0110943777 | +254 078888822Email: reservations@taitahillssafariresort.comWebsite: www.taitahillssafariresort.com

F Taita Hills Safari Resort & Spa 🄰 @taitahillresort 🔘 taitahillssafariresort